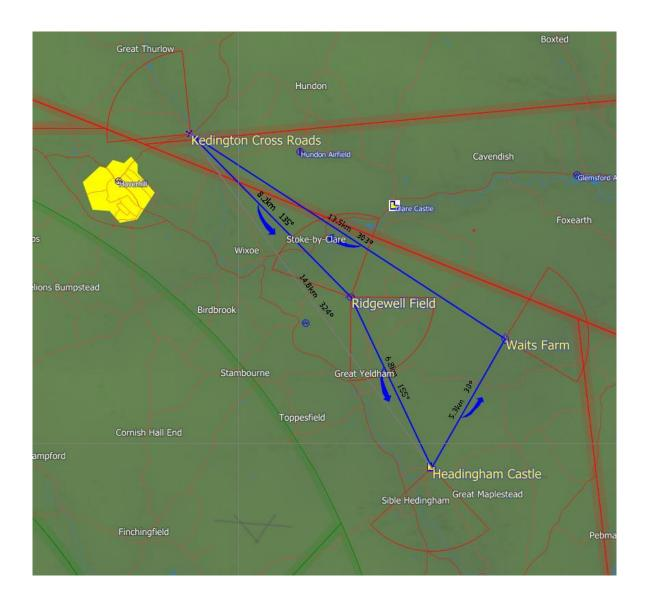
EGC Mini-Task (30km)

 ${\sf Ridgewell\ Field-Headingham\ Castle-Waits\ Farm-Kedington\ Crossroads-Ridgewell\ Field-Ridgewell\ Field$

Total Distance: 33.8 km

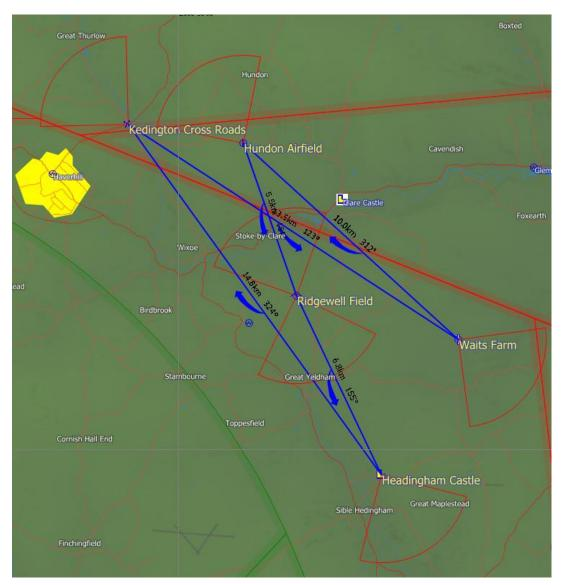


	Name	Longitude	Latitude	Distance	Radius
Start	Ridgewell Field	N52°02'51"	E000°33'32'		
1.Point	Headingham Castle	N51°59'32"	E000°36'05'	6.8km	155°
2.Point	Waits Farm	N52°02'02"	E000°38'23'	5.3km	30°
3.Point	Kedington Cross Ro	N52°06'00"	E000°28'30'	13.5km	303°
Finish	Ridgewell Field	N52°02'51"	E000°33'32'	8.2km	135°

EGC Mini-Task (50km)

Ridgewell Field – Headingham Castle – Kedington Crossroads – Waits Farm- Hundon Airfield – Ridgewell Field

Total Distance: 50.6 km

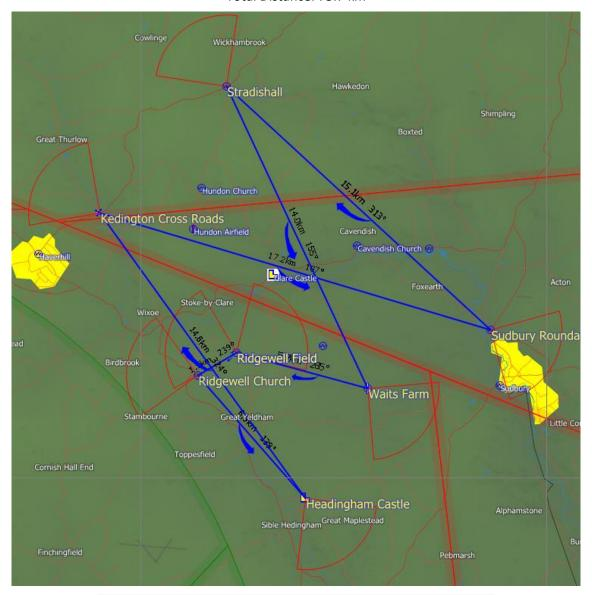


	Name	Longitude	Latitude	Distance	Radius
Start	Ridgewell Field	N52°02'51"	E000°33'32'		
1.Point	Headingham Castle	N51°59'32"	E000°36'05'	6.8km	155°
2.Point	Kedington Cross Ro	N52°06'00"	E000°28'30'	14.8km	324°
3.Point	Waits Farm	N52°02'02"	E000°38'23'	13.5km	123°
4.Point	Hundon Airfield	N52°05'39"	E000°31'56'	10.0km	312°
Finish	Ridgewell Field	N52°02'51"	E000°33'32'	5.5km	161°

EGC Club Task (75km)

Ridgewell Field – Ridgewell Church – Headingham Castle – Kedington Crossroads – Sudbury Roundabout – Stradishall – Waits Farm – Ridgewell Field

Total Distance: 75.7 km



	Name	Longitude	Latitude	Distance	Radius
Start	Ridgewell Field	N52°02'51"	E000°33'32'		
1.Point	Ridgewell Church	N52°02'20"	E000°32'07'	1.9km	239°
2.Point	Headingham Castle	N51°59'32"	E000°36'05'	6.9km	139°
3.Point	Kedington Cross Ro	N52°06'00"	E000°28'30'	14.8km	324°
4.Point	Sudbury Roundabo	N52°03'21"	E000°42'55'	17.2km	107°
5.Point	Stradishall	N52°08'53"	E000°33'11'	15.1km	313°
6.Point	Waits Farm	N52°02'02"	E000°38'23'	14.0km	155°
Finish	Ridgewell Field	N52°02'51"	E000°33'32'	5.7km	285°

EGC Club K-13 Task (22km)

This task will only be accepted to the leader board if flown in a K-13

Ridgewell Field – Half Moon Pub – Baythorne End Junction – Ridgewell Church – Clare Castle – Ridgewell Field

Total Distance 22.0 km



	Name	Longitude	Latitude	Distance	Radius
Start	Ridgewell Field	N52°02'51"	E000°33'32'		
1.Point	Half Moon Pub	N52°03'00"	E000°36'43'	3.7km	85°
2.Point	Baythorne End Jun	N52°03'27"	E000°30'47'	6.8km	277°
3.Point	Ridgewell Church	N52°02'20"	E000°32'07'	2.6km	144°
4.Point	Clare Castle	N52°04'36"	E000°34'55'	5.3km	37°
Finish	Ridgewell Field	N52°02'51"	E000°33'32'	3.6km	206°